KARIN BARTL – ABD AL-RAZZAQ MOAZ (EDS.)

RESIDENCES, CASTLES, SETTLEMENTS TRANSFORMATION PROCESSES FROM LATE ANTIQUITY TO EARLY ISLAM IN BILAD AL-SHAM

DEUTSCHES ARCHÄOLOGISCHES INSTITUT ORIENT-ABTEILUNG

Orient-Archäologie

Band 24



KARIN BARTL – ABD AL-RAZZAQ MOAZ (EDS.)

Residences, Castles, Settlements Transformation Processes from Late Antiquity to Early Islam in Bilad al-Sham

Proceedings of the International Conference held at Damascus, 5-9 November 2006

2008



Bibliografische Information der Deutschen Nationalbibliothek

Bartl, Karin / Moaz, Abd Al-Razzaq (Eds.):

Residences, Castles, Settlements. Transformation Processes from Late Antiquity to Early Islam in Bilad al-Sham; Proceedings of the International Conference held at Damascus, 5-9 November 2006.

[Red.: Orient-Abteilung des Deutschen Archäologischen Instituts,

Außenstelle Damaskus, POB 11870, Damaskus/Syrien.]

Rahden/Westf.: Leidorf, 2008 (Orient-Archäologie ; Bd. 24) ISBN 978-3-89646-654-9

Die Deutsche Nationalbibliothek verzeichnet diese Publikation in der Deutschen Nationalbibliografie. Detaillierte bibliografische Daten sind im Internet über http://dnb.d-nb.de abrufbar.

Gedruckt auf alterungsbeständigem Papier

Alle Rechte vorbehalten © 2008



Verlag Marie Leidorf GmbH Geschäftsführer: Dr. Bert Wiegel Stellerloh 65 · D-32369 Rahden/Westf. Tel: +49/(0)5771/ 9510-74

> Fax: +49/(0)5771/ 9510-75 E-Mail: info@vml.de Internet: http://www.vml.de

ISBN 978-3-89646-654-9 ISSN 1434-162X

Kein Teil des Buches darf in irgendeiner Form (Druck, Fotokopie, CD-ROM, DVD, Internet oder einem anderen Verfahren) ohne schriftliche Genehmigung des Verlages Marie Leidorf GmbH reproduziert werden oder unter Verwendung elektronischer Systeme verarbeitet, vervielfältigt oder verbreitet werden.

Umschlagentwurf: Petra Müller, Grafikdesign, Berlin
Titelvignette: Jabal Says (Foto: DAI, Franziska Bloch)
Redaktion: Deutsches Archäologisches Institut, Orient-Abteilung, Podbielskiallee 69-71, D-14195 Berlin
E-mail: orient@dainst.de – Homepage: http://www.dainst.org
Satzerstellung, Layout und Scans: Dr. Matthias Weis, Bollschweil
Druck und Produktion: DSC-Heinz J. Bevermann KG, Fleethweg 1, D-49196 Bad Laer

Transformation Processes between Late Antiquity and Early Islam in Bilad al-Sham

Proceedings of the International Conference held at Damascus, 2006

Patronage

H.E. Dr. Riyad Naassan Agha, Minister of Culture of Syria

Support

Ministry of Culture of the Arab Republic of Syria Direction Générale des Antiquités et des Musées de la Syrie Gerda Henkel Foundation, Düsseldorf Foreign Office of the Federal Republic of Germany, Division 610 (Dialogue with the Islamic World) German Embassy, Damascus German Archaeological Institute (DAI), Berlin

Organisation

Verena Daiber M.A., German Archaeological Institute (DAI), Damascus

Editorial work

Dr. des. Franziska Bloch, German Archaeological Institute (DAI), Damascus

Contents

Bassam Jamous	
Preface	XI
Abd al-Razzaq Moaz Preface	XIII
Karin Bartl Preface	XV
Oleg Grabar Umayyad Art: Late Antique or Early Islamic?	1
Nasser Rabbat Umayyad Architecture: A Spectacular Intra-Cultural Synthesis in Bilad al-Sham	13
Tilo Ulbert 50 Jahre Forschungen in Resafa/Sergiupolis. Struktur und Kontinuität	19
Dorothée Sack Resafa – Sergiupolis/Rusafat Hisham – neue Forschungsansätze	31
Gérard Charpentier – Maamoun Abdulkarim Une première campagne d'étude sur la mosquée d'al-Bara	45
Christine Strube Al Andarin/Androna: Site and Setting	57
Marlia Mango Baths, reservoirs and water use at Androna in late antiquity and the early Islamic period	73
Michał Gawlikowski Palmyra in the Early Islamic Times	89
Claudia Bührig Gadara/Jadar/Umm Qays. Continuity and change of urban structures from a Hellenistic hilltop site to an Umayyad scattered settlement	97

Ian Simpson Market Buildings at Jerash: Commercial Transformations at the Tetrakonion in the 6 th to 9 th c. C.E.	115
Denis Genequand Trois sites omeyyades de Jordanie centrale: Umm al-Walid, Khan al-Zabib et Qasr al-Mshatta	125
Ignacio Arce Hallabat: Castellum, Coenobium, Praetorium, Qaṣr. The Construction of a Palatine Architecture under the Umayyads (I)	153
Ignacio Arce The Palatine City at Amman Citadel. The Construction of a Palatine Architecture under the Umayyads (II)	183
Alison McQuitty Khirbat Faris: a rural settlement on the Karak Plateau during the Late Antique – Early Islamic transition	217
Barbara Finster 'Anjar: spätantik oder frühislamisch?	229
Alastair Northedge The Umayyad Desert Castles and Pre-Islamic Arabia	243
Denis Genequand The New Urban Settlement at Qasr al-Hayr al-Sharqi: Components and Development in the Early Islamic Period	261
Dina Bakour The Animal Sculptures at the Qasr al-Hayr al-Gharbi	287
Muna Mu'azzin Safaitic Inscriptions from Jabal Says in the Damascus National Museum	301
Franziska Bloch Jabal Says – from frontier protecting Castrum to cross-frontier Qaṣr?	309
Michael C. A. Macdonald Transformation and Continuity at al-Namāra: Camps, Settlements, Forts, and Tombs	317
Hussein Zeinaddin Die Inschriften von al-Namara	333

List of Contributors

Dr. Maamoun Abdulkarim Mission archéologique syro-française de la Syrie du Nord Damascus University – Department of Archaeology P.O. Box 32032 Damascus, Syria maamounk@scs-net.org

Dr. Ignacio Arce Spanish Archaeological Mission to Jordan Spanish Embassy P.O. Box 454 Amman, Jordan dr.ignacio.arce@gmail.com

Dina Bakour M.A. Directorate General of Antiquities and Museums Damascus, Syria dbakkour@yahoo.com

PD Dr. Karin Bartl Deutsches Archäologisches Institut Orient-Abteilung, Außenstelle Damaskus P.O. Box 11870 Damascus, Syria bartl@damaskus.dainst.org

Dr. des. Franziska Bloch Deutsches Archäologisches Institut Orient-Abteilung, Außenstelle Damaskus P.O. Box 11870 Damascus, Syria bloch@damaskus.dainst.org

Dr. Ing. Claudia Bührig Deutsches Archäologisches Institut Orient-Abteilung Podbielskiallee 69–71 14195 Berlin, Germany clb@dainst.de

Dr. Gérard Charpentier IFPO Beyrouth P.O. Box 11-1424 Beyrouth, Liban g.charpentier@ifporient.org Prof. em. Dr. Barbara Finster Domstr. 11 96049 Bamberg, Germany b.finster@t-online.de

Prof. Dr. Michał Gawlikowski Polish Centre of Mediterranean Archaeology Warsaw University 4, Nowy Swiat St. 00-487 Warszawa, Poland m.gawlikowski@uw.edu.pl

Dr. Denis Genequand Council for British Research in the Levant & Service cantonal d'archéologie 4 Rue du Puits-St-Pierre 1204 Genève, Switzerland dgenequand@yahoo.fr

Prof. em. Dr. Oleg Grabar Institute for Advanced Study in Princeton Einstein drive Princeton, NJ 08540, USA grabar@ias.edu

Dr. Markus Gschwind c/o Institut für Vor- und Frühgeschichtliche Archäologie und Provinzialrömische Archäologie Ludwig-Maximilians-Universität Geschwister-Scholl-Platz 1 80539 München, Germany gschwind@vfpa.fak12.uni-muenchen.de

Prof. Dr. Claus-Peter Haase Museum für Islamische Kunst Bodestr. 1–3 10178 Berlin, Germany c.p.haase@smb.spk-berlin.de

Haytham Hasan M.A. Direction Générale des Antiquités et des Musées Service des Fouilles et des Études Archéologiques Damas, Syrie haythamalihasan@yahoo.com HDoz PD Dr. Stefan Heidemann Friedrich-Schiller-Universität Jena Institut für Sprachen und Kulturen des Vorderen Orients Sellierstr. 6 07745 Jena, Germany x7hest@uni-jena.de

Christoph B. Konrad M.A. Meckenheimer Allee 138 53115 Bonn, Germany ch.konrad@samarrafinds.net

Prof. Dr. Michaela Konrad Otto-Friedrich-Universität Bamberg Institut für Archäologie, Bauforschung und Denkmalpflege Archäologie der Römischen Provinzen Am Kranen 12 96045 Bamberg, Germany michaela.konrad@uni-bamberg.de

Prof. Dr. Thomas Leisten Princeton University Department of Art & Archaeology 371 McCormick Hall Princeton, NJ 08544, USA leistent@Princeton.edu

M.C.A. Macdonald
Oriental Institute
University of Oxford
Pusey Lane
Oxford, OX1 2LE, United Kingdom
michael.macdonald@orinst.ox.ac.uk

Dr. Marlia Mundell Mango Institute of Archaeology 36 Beaumont Street Oxford, OX1 2PG, United Kingdom marlia.mango@sjc.ox.ac.uk

Dr. Alison McQuitty 37 Cholmeley Rd Reading RG1 3NQ, United Kingdom alison.mcquitty@ntlworld.com

Dr. Michel al-Maqdissi Direction Générale des Antiquités et des Musées Service des Fouilles et des Études Archéologiques Rue Qasr el-Heir Damas, Syrie antiquities@net.sy Prof. Dr. Jan-Waalke Meyer J.-W. Goethe-Universität Frankfurt Archäologisches Institut, Archäologie und Kulturgeschichte des Vorderen Orients Postfach 146 Grüneburgplatz 1 60629 Frankfurt, Germany j.w.meyer@em.uni-frankfurt.de

Muna Mu'azzin
Damascus National Museum – Islamic Department
Directory General of Antiquities and Museums
Damascus, Syria
antiquities@net.sy

Prof. Dr. Alastair Northedge UFR d'Art et d'Archéologie Université de Paris I 3, rue Michelet 75006 Paris, France Alastair.Northedge@univ-paris1.fr

Prof. em. Dr. Solange Ory Professeur émérite de l'Université de Provence, "Le Laubassane" 11, Avenue Léo Lagrange 13090 Aix en Provence, France ory@mmsh.univ-aix.fr

Prof. Dr. Nasser Rabbat Aga Khan Professor of Islamic Architecture MIT, Room 10-390 Cambridge, MA 02139, USA nasser@mit.edu

Dr. Marie-Odile Rousset CNRS – UMR 8176 Orient et Méditerranée 108 rue Hénon 69004 Lyon, France morousset@ivry.cnrs.fr

Prof. Dr.-Ing. Dorothée Sack Technische Universität Berlin Historische Bauforschung, Masterstudium Denkmalpflege, Sekr. A58 Straße des 17. Juni 152 10623 Berlin, Germany msd@tu-berlin.de

Dipl.-Ing. Ulrike Siegel
Deutsches Archäologisches Institut
Orient-Abteilung
Podbielskiallee 69–71
14195 Berlin, Germany
uls@orient.dainst.de

Ian Simpson Department of Cross-Cultural and Regional Studies University of Copenhagen Snorresgade 17–19 2300 Copenhagen S, Denmark isimpson@hum.ku.dk

Prof. Dr. Christine Strube Institut für Altertumswissenschaften Seminar für Byzantinische Archäologie und Kunstgeschichte Marstallhof 4 69117 Heidelberg, Germany Christine.Strube@urz.uni-heidelberg.de Prof. em. Dr. Thilo Ulbert Becker-Gundahl-Str. 44 81479 München, Germany cht.ulbert@t-online.de

Dr. Ghazwan Mustafa Yaghi Museum of Arabic Medicine and Science Bimaristan al-Nuri Damascus, Syria gyaghi@yahoo.com

Hussein Zeinaddin M.A. Direction Antiquités et des Musées de Suweida Suweida, Syrie zhussein@maktoob.com

Editorial note

Where transliterated Arabic texts or words are cited, the system of transliteration specified in the International Journal of Middle Eastern Studies has been followed throughout. This is meant to be understood as a compromise between the competing constraints of simplicity and scholarly rigour. The exceptions to this general rule are few.

Franziska Bloch

Transformation and continuity at al-Namāra: Camps, settlements, forts, and tombs

Michael C. A. Macdonald

1 A DESCRIPTION OF AL-NAMĀ-RA AND ITS SURROUNDINGS

The Wādī al-Shām and the Wādī al-Gharz are the two major seasonal water courses which drain the eastern slopes of Jabal al-ʿArab (Fig. 1). They are joined by numerous smaller wadis as they run north-eastwards through the *ḥarra* (or basalt desert) to the alluvial plain of the Ruḥba. Al-Namāra lies at the point where the Wādī al-Shām is joined by a smaller wadi 'flowing' from the south. The gorges through which both wadis have flowed, now spread out into a small basin, framed by the high wadi banks, of approximately 800 m east-west x 400 m north-south, in the centre of which there is an 'island' rising above the wadibed (Fig. 2).

Downstream of the island, the combined wadis run northwards into a wide plain (Fig. 3) some 10 km north-south and between 0.5 and 2 km eastwest. This is known as Ishbikket en-Namāra, a name indicating a network of wells and other water-sources. At the northern end of this plain, the wadi banks converge and it is at this point that the barrage of a modern dam was built in the early 1990s. Beyond the barrage, the wadi continues its north-eastwards course until it debouches into the rich alluvial plain of the Ruhba.

The Wādī al-Shām, in the area of al-Namāra, must always have been extremely fertile. There are still many *ghudrān*, or stretches of wadi where water remains long after the flash floods, and, in the days before the dam was created, the *sayl* (or seasonal flash flood) would have flowed through numerous meanders in the wide plain of Ishbikket en-Namāra, and the water would have remained in these after the flood had lost its force. There are also a number of wells in the section of the wadi north of the barrage, and the Ruḥba – a large area of winter and spring pasture – is not far away. Thus, this must always have been a favourite camping ground for the nomads of the region, as well as a place which, with relatively small modifi-

cations, could be made to support a small permanent population.

We know from the Safaitic inscriptions that the name 'Namāra' dates from at least the Roman period¹, and that it was a favourite watering-place for the nomads who carved these graffiti. These nomads believed there was a goddess, 'It h-nmrt, who guarded the place², and an echo of this belief seems still to have been present in the mid-nineteenth century. Cyril C. Graham – the first western traveller to visit the site – was told that the mediaeval mausoleum on the island (Fig. 4), which, at that time, was adorned with many rags and cloths, had been "the residence at some remote period of a lady who bore the gentle name of 'Nimreh bint en-Nimúr' (Pantheress daughter of Panthers)"³.

Such beliefs are understandable, since al-Namāra must always have been a vital *maḥḍar*, or place of permanent water where each year the nomads gather towards the end of the summer to await the first rains. Another such *maḥḍar* is at Jabal Says, and this also had its tutelary goddess in

In the Safaitic inscriptions, it is called *h-nmrt*, in which the *h*- is the definite article, and thus the name is parallel to modern al-Namāra. Many of the inscriptions mention that their authors watered there, or camped there during the dry season because of its permanent water (*hdr*, see Macdonald 1992, 29 and 39, n. 62). One author even dates his text to the year he escaped from "Namārat of the government" (*nmrt h-slṭn*, Littmann 1943, no. 540), presumably referring to the Roman military presence there.

² See Macdonald *et al.* 1996, 466.

Graham 1858, 240. Seventy years later, little seems to have changed, see Stoever – Norris 1930, 26. In fact, the name almost certainly has nothing to do with Arabic *nimr* "panther", but is probably related to Arabic *namīr* "pure, healthy" (of water), as was recognized by Wetzstein (1860, 35–36), and cf. Sabaic *nmr* "part of the structure of a dam" (Beeston *et al.* 1982, 97). Note, however, that von Oppenheim (1899, 224) was told that it was "das Grabgebäude eines alten Beduinenschēchs, welcher sich angeblich Nemār nannte und der von den Arabern geschaffene Heros Eponymos des Ortes ist."

pre-Islamic times⁴. At various periods the natural qualities of al-Namāra have been enhanced by human engineering, the ruins of which still partially function, even though they are now overshadowed by the large modern dam.

It was the sight of the destructive effects on the ancient site caused by the extraction of ballast in building this dam which led me to propose to the DGAM an archaeological and epigraphic rescue survey at al-Namāra. The DGAM immediately arranged with the appropriate Ministry to halt the extraction, and kindly agreed to the Rescue Survey. This began in the autumn of 1996, with Hasan Hatoum, Frank Braemer and Jean-Claude Échallier taking on the archaeological work, and Hussein Zeinaddin and myself the epigraphic. Hussein Zeinaddin's paper on the epigraphic survey will be found elsewhere in this volume. I was asked to discuss the archaeological remains at al-Namāra within the context of the subject of this conference. In order to do so, I have naturally had to rely very heavily on the material in Frank Braemer and Jean-Claude Échallier's Interim Report⁵ and have used many of their photographs. I am most grateful to them for kindly allowing me to use these materials in this paper and, naturally, they are in no way responsible for any misuse I have made of their data and conclusions.

Al-Namāra is remarkable for the extent, density, and variety of occupation at and around the site. This is unusual in the middle of the *ḥarra* east of Jabal al-ʿArab. I will describe each of the different forms of occupation and conclude with some tentative interpretations.

2 CAMPSITES

2.1 CAMPSITES OF NOMADS

These, no doubt, are from many different periods, and are scattered over the plateaux above the wadi and on the wadi banks (Fig. 5). Many of them have been reused over and over again and the remains are very confused. They consist not only of areas cleared of stones, where the tents would have been pitched, but of small structures of various sorts for the storage of equipment and the shelter or isolation of individual animals overnight, as well as larger enclosures for the herds. Alas, no dating evidence for any of these campsites could be discovered.

2.2 U-SHAPED CAMPSITES

However, there are also campsites of a different sort (Fig. 6). On the western and eastern plateaux

above the wadi there are several hundred uniform structures, each consisting of a U-shaped wall about 60 cms high enclosing an area of approximately 6 m x 7 m which has been cleared of stones. Each one is separate but they are spaced at regular intervals with their open sides facing larger areas cleared of stones. Among these structures, and on the fields which I shall describe in a moment, a systematic search revealed pottery only of the Roman and Byzantine periods. I shall return later to a suggested interpretation of these structures.

3 FIELDS

Many, if not all, the large areas cleared of stones, appear to have been fields. Some 300 m west of the Wādī al-Shām, there is, for instance, a field approximately 500 m long by 150 m wide. This has been cleared of stones which have been used to form walls marking the long sides, as well as a dividing wall in the middle (Fig. 7 a). There is a drainage channel in the lower part of the field. We know that the stones were cleared a considerable time ago, because much of the earth has subsequently blown away, revealing the underlying stones. In other cases, fields have been stripped of stones and these have been used to form demarcation walls, but have also been left in piles within the fields (Fig. 7 b). In addition, there are channels bringing water to the fields often from more than a kilometre away, see 4.1 below. There are bands of such fields side by side over an area of approximately 3.25 hectares, often with fairly sophisticated arrangements for irrigation. Field and irrigation systems of this sort are rare in the harra, the only other one so far known being a single field 3 km to the north of al-Namāra on the left bank of Wādī al-Shām.

4 HYDROLOGICAL WORKS

4.1 IRRIGATION CHANNELS

There are extensive hydrological installations at al-Namāra. The fields would have been watered

⁴ See Macdonald *et al.* 1996, 466.

The initial phase of the Archaeological Section of the 'Namārah Rescue Survey' was completed in 1996, and in 1998 an Interim Report on it was produced on CDROM entitled "Projet de sauvetage archéologique et épigraphique sur le site de al-Namara, Syrie", by F. Braemer and J.-C. Échallier. Copies of the CDROM were deposited in the libraries of the French and German Institutes in Damascus and the British Institute in Amman, as well as the Sackler Library, Oxford, and the Centre de Recherches Archéologiques, Valbonne, France. The first season of the Epigraphic Section of the survey took place in 1996, and further seasons are planned.

by the winter rains in a good year but were also irrigated by water channelled from dams in the Wādī al-Shām, when it was in flood. One of these (Fig. 8) is more than 2.5 km long and irrigates a band of fields 100 m wide. A smaller, secondary channel catches any run-off rain-water from the fields.

4.2 DAMS AND WELLS

A second group of hydrological works was intended to arrest the flow of water during the flash-floods long enough for a considerable amount to sink into the ground and enrich the aquifer. This required a basin where the water could stand for some time to allow it to seep down through the earth (Fig. 9). During the sayl, the flow of water in Wādī al-Shām is too strong for such a basin to be located in its bed, and it was therefore placed in the tributary wadi, not far from the south-eastern end of the island. However, in order not to lose the water in the Wadī al-Sham, two dams were created at approximately 2 kms and 1 km upstream of the island, with the aim of raising the level of the water trapped behind the dams to the height of channels which then led it some 800 m to the basin in the smaller wadi, south-east of the island. Although the basin seems to have been relatively small (approx. 0.25 km² in area, and of an unknown depth) this would probably have been sufficient in a normal year to provide perennial water in the wells dug a little way to the north⁶ (Fig. 10). Five of these were identified, with diameters up to 5 m, though there may well have been more, since all those identified had been partially destroyed. Fortunately, the bulldozers destroyed only half of the largest well (Fig. 10), and enough remains to see its construction.

4.3 ACCESS TO THE LARGEST WELL

There is a well-protected access-route from the top of the island leading to this well (Fig. 11). It runs in a straight line between two carefully constructed walls for a length of 185 m with a width which varies between 6.5 and 7 m. The walls are still at a height of 1.75 m at the gateway where it meets the wall enclosing the top of the island.

5 THE ISLAND

5.1 THE MEDIAEVAL MAUSOLEUM

The summit of the island contains the heart of the settlement at al-Namāra. Nowadays, it is full

of Bedouin tombs constructed from the rubble of earlier structures together with an enclosure of uncertain date (Fig. 12 h). The most striking feature is the mausoleum (Fig. 4, Fig. 12 g), constructed on part of the site of the Roman fort (Fig. 12 a) and incorporating some of its features, notably the Greek inscription and, presumably, the stone doors. A second lintel, uninscribed but with identical holes for the door sockets, was found among the rubble northwest of the fort. Although the supports for two arches survive inside the mausoleum, the roof and the upper parts of the walls have unfortunately collapsed obscuring any burial or cenotaph which the building may have contained. On the western and southern slopes of the island is another wall of uncertain age and purpose (Fig. 12 f).

5.2 THE ROMAN FORT

The plan of the Roman fort can still be discerned (Fig. 12 a). It forms a trapeze, 44 m long, 16 m wide at the northern end and 34 m at the southern. It thus covers approximately 1300 m² or roughly a third of the available space, and it occupies the whole of the southern end of the top of the island. The walls of the fort vary in thickness between 1 m and 2.5 m and its only entrance, which incorporates a chicane, is on the east side facing the gate leading to the passage to the well, nowadays obscured by the mausoleum (Fig. 12 g). At the south-western corner of the fort there is a tower 4 x 4 m square (Fig. 12 b).

5.3 THE ENCLOSURE WALL

The summit of the island was enclosed by a wall (Fig. 12 d) which incorporated the walls of the fort. It is impossible to establish its original height, but its width varies from 1.5 m to 2.8 m. The relationship of this enclosure wall to the walls of the fort shows that they must be contemporary. As well as the gate leading to the ramp down to the well (Fig. 12 c), there is, on the north-western side, a small doorway, 1 m wide (Fig. 12 e).

W.H. Waddington notes in his journal for Saturday, 12th April 1862, that the area around the island was the "seul endroit où il y a de l'eau toute l'année" (Chabot 1939, 366), see also Waddington 1870, 522. Wetzstein (1860, 35) describes it as "die einzige niemals versiegende Quelle in jenen weiten vulkanischen Gegenden."

5.4 THE POTTERY⁷

The pottery collected within the walls of the fort dates for the most part to the third and fourth centuries AD, a date which ties in well with the date of the unfinished Greek inscription re-used in the mausoleum, see below. However, there were a few sherds which could be dated to the first or second centuries AD and which might point to an earlier occupation of which no architectural traces remain. Outside the walls of the fort, but within the enclosure wall around the summit, the sherds are almost entirely Islamic. A small number are Umayyad and perhaps early Abbasid – suggesting perhaps a reoccupation in the eighth century – and the rest are Ayyubid/Mamluk.

6 ROMAN INSCRIPTIONS

On the north and north-eastern slopes of the island, and on the wadi banks surrounding it, there are a number of Greek, Latin and Safaitic graffiti. Some of the Greek and Latin texts are explicitly by soldiers, and most of the others in these languages are probably of military origin as well. Some of them record the villages from which their authors came, and these are all in the Hawran. So it may be that these men were chosen for their local geographical, social, and possibly linguistic, knowledge. The lintel with the unfinished Greek inscription (Fig. 13 a)8 mentioning Caracalla (reigned 198-217) or Elagabulus (reigned 218-222) presumably came from the Roman fort. There are also two Latin graffiti mentioning the III Legion Cyrenaica on the wadi banks9, and Waddington and de Vogüé copied a graffito recording the II Legion Parthica¹⁰. We have not yet rediscovered this last text and it may have been lost in the destruction of the early 1990s. There is also a Greek graffito by a dromedarius11, as well, of course, as numerous Safaitic inscriptions on the wadi banks and beyond, on which see Hussein Zeinaddin's paper in this volume.

7 A ROMAN ROAD?

A number of travellers and scholars, including Poidebard, have reported clear traces of what they have taken to be a 'Roman' road running from north-east of al-Namāra to the Ruḥba¹². Thus Poidebard wrote,

on comprend que les Romains aient immédiatement songé à établir dans la plaine, à l'est du Djebel Druze et du Ṣafa, en avant de la frontière, une route-*limes* fortifiée. Cette première ligne tiendrait en surveillance et en garde les riches pâturages de la Rouḥbé, les point d'eau du Djebel Seis et du Ṣafa, qui, avec leurs refuges de basalte voisins, pouvaient être un lieu de concentration pour les tribus nomades, tentées d'attaquer Damas ou de gêner les communications commerciales et militaires de Boṣra à Palmyre. Ressources et avantages naturels de la contrée qui favorisaient, par ailleurs, l'établissement d'une route fortifiée Boṣra–Salkhad–Nemāra–Qaṣr el Abyaḍ–Djebel Seis–Palmyre¹³.

There is indeed a cleared track with a consistent width of between 12.60 and 12.80 m., delineated by low walls (made out of the stones cleared from the track), which runs some 20 km from Ishbikket en-Namāra to the Ruḥba (see Fig. 3). However, it does not appear to be part of any road system¹⁴ and there is unfortunately no indication that it is Roman – for instance it has no central line and no camber.

8 CEMETERIES

To the north of the island on the plateau above the wadi within a low enclosure wall are hundreds of single upright stones in regular rows approximately 1.75 to 2 m apart (Fig. 14). Unfortunately, none are inscribed, but they give the very strong impression of a grave-yard for a large number of people who had died at the same time, as, for instance, for those killed in a battle.

⁷ The Namārah Rescue Survey is most grateful to Pierre-Marie Blanc for identifying all the pottery collected by the Survey.

⁸ Cagnat – Lafaye 1906, no. 1255 = Waddington 1870, no. 2264.

⁹ One is Waddington 1870, no. 2281 (see Fig. 13 b), the other is new

¹⁰ Waddington 1870, no. 2279.

Cagnat - Lafaye 1906, no. 1259 = Waddington 1870, no. 2267. First correctly read as two inscriptions in Littmann et al. 1915, nos 746 and 747. See Fig. 13 c.

It was first recorded by Graham (1858, 239, and marked on his map opposite p. 227), and de Vogüé – Waddington (Waddington 1870, 522), though none of these attribute it to the Romans. Wetzstein (1860, 35) seems to have been the first to call it "eine Römerstrasse", and was followed in this identification by von Oppenheim, 1899, 225–226.

Poidebard 1928, 118. The cleared tracks which he took to be Roman roads are shown on his map (1928, Pl. XL) and his aerial photograph of al-Namāra (1928, Pl. XLIV, 1). It should be noted that the 'cross-bar' of the "T, régulier et renversé" at the "Carrefour de Nemara", i.e. the southern end of the track is still visible (see Fig. 3) and is not a road, but appears to be the barrage of a dam or weir.

The track marked "vers Damas" on Poidebard's map (128, Pl. XL) is not visible on the ground nowadays, and neither is the extension of the road which he shows running through the Ruhba.

9 THE TOMB OF MAR° AL-QAYS

Due east of the island is a much grander tomb, though sadly in a very ruinous state (Fig. 15). This is the tomb of Mar³ al-Qays which was discovered by Dussaud and Macler in 1901¹⁵. The doorway was at the eastern end and on the lintel was the five-line epitaph of Mar' al-Qays, written in the Arabic language using the Nabataean script. It is still one of the earliest and longest texts in pre-Islamic Arabic so far discovered. The inscription (now in the Louvre)16 is rightly famous, but the tomb has been strangely neglected. Despite the fact that it has been substantially plundered for building materials for the Bedouin tombs built up against it, the plan can still be discerned and it was possible to correct the dimensions given by Dussaud and Macler¹⁷. It was a square building with sides of 4.30 m, probably surmounted by a pyramidal roof, as Dussaud had speculated 18. Two capitals are preserved, one with largely undamaged decoration on all four sides (Fig. 16)¹⁹.

10 CONCLUSIONS

Although a second archaeological season is planned and several more epigraphic campaigns will be needed to complete the survey, the work so far has suggested possible new answers to questions which have been debated since the early twentieth century.

The first is why the Romans should have garrisoned this particular place. Until this survey, the mausoleum on the island was generally thought to be the Roman fort²⁰, so this question was complicated by the tiny size of the structure which could not have accommodated more than a handful of men. We now know that the fort was of a size sufficient to accommodate at least 50 men. As noted above, theories that al-Namāra was on a network of Roman roads have not been borne out by the survey.

Nor does it seem very likely that the military post was intended to control, or even prevent, movement from the desert into the settled regions of the Ḥawrān. The fort at al-Namāra is far too isolated and too far out in the desert to do any such thing – anyone wishing to reach Jabal al-ʿArab could easily bypass al-Namāra and join the Wādī al-Shām further upstream, or follow the Wādī al-Gharz. Instead, I would suggest that the motives for placing a small fort here, as at Jabal Says, Burquʿ, Azraq, and probably Dayr al-Kahf, was to control these maḥādir, or semi-permanent sources of water, on which the nomads relied during the dry season (al-qayz) after the pasture has dried up, and at which they gather to wait for the

October rains. Without such places, the nomads and their herds die. It was for exactly this reason that, in the 1930s and 1940s, Glubb Pasha placed similar small forts at the *maḥāḍir* in Jordan and it was one of the key reasons for his success in bringing the Bedouin there more or less under government control.

Having made firm friends of all the nomadic tribes of Trans-Jordan, one step remained in order to make government control permanent. This was to build a fort on every permanent well. ... Four such forts were erected, at Azraq, Bair, Juffer and Rum. At Mudawara, we occupied an old fort built by the Turks. ... Our forts were not made to resist artillery, but might conceivably be attacked by a force of several thousand Ikhwan raiders from central Arabia. These men were often fearless and might try and climb the wall on one another's shoulders. We accordingly designed our forts to enclose an open space some twenty

Dussaud – Macler 1903, 26–27 [428–429] Pl. IV, 2. This is not Imru° al-Qays ibn Huğr, the famous pre-Islamic Arab poet of the sixth century, but Mar° al-Qays ibn ʿAmr, of two centuries earlier, who was almost certainly the second king of the Lakhmid dynasty at al-Hīra in southern Mesopotamia, see Shahīd 1984, 32–33.

Registration no. A.O. 4083. See most recently Bordreuil et al.
 Dussaud – Macler 1903, 26 [428], "édifice rectangulaire (3 m. x 4 m. 40)".

Dussaud - Macler 1903, 27 [429]. "Il est difficile de dire si cet édifice était surmonté d'une pyramide comme beaucoup de monuments similaires en Syrie." I am most grateful to Denis Genequand for kindly supplying the following note on similar tombs. "Only one tomb with a pyramidal roof is known from the Ḥawran and that is the tomb of Amrath/Ḥamrat in Suwaydah. It is no longer standing but was recorded by Bankes (see Sartre-Fauriat 2004, 96 [V G 7], 267) de Vogüé, Brünnow and Domaszewski, and others (see Dentzer-Feydy 1986, 263-265 and references there, and the reproduction of de Vogüé's drawing on p. 264). The roof appears to have been in the form of a step-pyramid. Another, of roughly the same date i.e. first century B.C./A.D., in which the roof was a standard pyramid, was the tomb of Sampsigeramus recorded (as the "Cœnotaphe de Caïus Caesar") near Ḥoms by L. F. Cassas (1799, I, nos 21 and 22). In northern Syria, pyramid-roofed tombs are common in late antiquity, but elsewhere they are usually dated to the first century B.C./A.D."

Dussaud – Macler published a drawing of one side of this, all that was visible from its position built into a modern Bedouin tomb (1903, Pl. II, 3 opposite p. 14 [416]).

For example, de Vogüé 1865, 69 "les Romains avaient choisi ces deux points [Jabal Says and al-Namāra] pour y faire des établissements militaires; celui de Némara n'était qu'un poste de quelques hommes, qui n'offre aujourd'hui aucun intérêt architectural ..." see also de Vogüé 1868–1877, 146, and Stoever – Norris 1930, 26. Heinz Gaube describes it as the Roman fort an planned it as such, though he expresses doubts as to whether it is in its original form (1974, 4–5 Abb. 2 and Taf. I). Note that what he marks as 'North' on this plan is actually East.

yards square [roughly 16.72 m²], surrounded by walls twelve feet high [3.65 m]. At diagonally opposite corners we built towers two storeys high, with loopholes to shoot in enfilade down the walls²¹.

It is interesting to note that the total area of each of Glubb's forts was less than 50 m², whereas the Roman fort at al-Namāra had an area of 1300 m². It would therefore have been able to accommodate the sizable body of men needed to guard a mahdar spread over approximately 25 km².

The second question, which has also been discussed for over a century, is why Mar³ al-Qays was buried at al-Namāra. When one visits al-Namāra, one realises that the square tomb with its pyramidal roof must have looked totally out of place in a landscape whose only features are the millions of basalt rocks littering the desert floor. The tomb, like the script of the epitaph, looks like an import from the settled interior of the Province, not a manifestation of desert society. If the tomb and the epitaph reflect Mar' al-Qays' self-view, it is difficult to believe that he would have chosen to be buried in an empty plain a kilometre east of a maḥḍar and a Roman fort. However, what if he had been killed in battle here - presumably a battle he had lost since it is not mentioned in the

epitaph? The campsites mentioned above with their rows of almost identical tent clearances and protecting walls could have been military encampments, and the pottery collected among them would not exclude a date in the early fourth century. Similarly, the regular rows of hundreds of apparent grave stelae, might suggest that there had been a battle here, though only further exploration will reveal whether or not this is correct, and here, as yet, we have no dating evidence. If Mar³ al-Qays was killed in a battle here, he must surely have been on the same side as the Romans, since, if not, they would hardly have permitted his tomb to be built so close to their fort, and had the fort been abandoned by that time, it is surely more likely that the tomb would have been built in a prominent position on the top of the island.

All this, of course, is pure speculation based on disconnected fragments of evidence, though it is hoped that the coming seasons of the Survey may provide some more data. Discussions about the transformations at al-Namāra will continue for many years, but it is hoped that the Rescue Survey has at least provided a little more ammunition for all sides in the debate.

Glubb 1983, 104–105.

BIBLIOGRAPHY

Beeston, A.F.L. – Ghul, M.A. – Müller, W.W. – Ryckmans, J. 1982

Sabaic Dictionary (English-French-Arabic). Louvain-la-Neuve.

Bordreuil, P. – Desreumaux, A. – Robin, C.J. – Teixidor, J. 1997

205. Linteau inscrit : AO 4083. in Y. Calvet – C.J. Robin, Arabie heureuse Arabie déserte. Les antiquités arabiques du Musée du Louvre. Notes et documents des musées de France 31, Paris, 265–269.

CAGNAT, R – LAFAYE, G. 1906

Inscriptiones Graecae ad res Romanas pertinentes. III. Paris.

Cassas, L. F. 1799

Voyage pittoresque de la Syrie, de la Phoenicie, de la Palestine et de la Basse-Égypte (3 tomes).

Снавот, Ј-В. 1939

Le voyage en Syrie de W.R. [sic] Waddington, in: Mélanges syriens offerts à Monsieur René Dussaud par ses amis et ses élèves. Bibliothèque archéologique et historique 30.1, Paris, 351–366.

Dentzer-Feydy, J. 1986

Décor architectural et développement du Hauran dans l'antiquité (du I^{er} s. av. au VII^e s. de notre ère, in: J-M. Dentzer (ed.), Hauran I recherches archéologiques sur la Syrie du Sud à l'époque hellénistique et romaine. Bibliothèque Archéologique et Historique 124, Paris, 261–309.

Dussaud, R. – Macler, F. 1903

Mission dans les régions désertiques de la Syrie moyenne. Paris.

Elisséeff, N. 1993

s. v. Namāra, in Encyclopaedia of Islam, New Edition, 7, 944–947.

GAUBE, H. 1974

Ein arabischer Palast in Südsyrien. Hirbet el-Baida, Beiruter Texte und Studien 16. Wiesbaden

GLUBB, J.B. 1983

The Changing Scenes of Life. An Autobiography. London.

GRAHAM, C.C. 1858

Explorations in the Desert East of the Haurán and in the Ancient Land of Bashan, Journal of the Royal Geographical Society 28, 226–263.

LITTMANN, E. 1943

Safaïtic Inscriptions. Syria. Publications of the Princeton University Archaeological Expeditions to Syria in 1904–1905 and 1909. Division IV, Section C. Leiden.

LITTMANN, E. – MAGIE, D. – STUART, D. R. 1915 Greek and Latin Inscriptions in Syria, Southern Syria, Ḥaurân Plain and Djebel Ḥaurân. Publications of the Princeton University Archaeological Expeditions to Syria in 1904–1905 and 1909. Division III, Section A, Part 5. Leiden.

MACDONALD, M.C.A. 1992

North Arabian Epigraphic Notes I, Arabian Archaeology and Epigraphy 3, 23–43.

Macdonald, M.C.A. – Al-Mu'azzin, M. – Nehmé, L. 1996

Les inscriptions safaïtiques de Syrie, cent quarante ans après leur découverte, Comptes rendus de l'Académie des Inscriptions & Belles-Lettres, 435–494.

VON OPPENHEIM, M. 1899–1900

Vom Mittelmeer zum Persischen Golf durch den Ḥaurān, die syrische Wüste und Mesopotamien. Berlin.

POIDEBARD, A. 1928

Reconnaissance aérienne au Ledjā et au Ṣafā (mai 1927), Syria 9, 114–123.

SARTRE-FAURIAT, A. 2004

Les voyages dans le Ḥawrān (Syrie du Sud) de William John Bankes (1816 et 1818). Bibliothèque archéologique et historique 169. Bordeaux.

Shahīd, I. 1984

Byzantium and the Arabs in the Fourth Century. Washington, D.C.

STOEVER, E.R. - NORRIS, F.A. 1930

Geography and Itinerary. Syria: Publications of the Princeton University Archaeological Expeditions to Syria in 1904–1905, Division I, Section A. Leiden.

de Vogüé, M. 1865

Syrie centrale. Architecture civile et religieuse du I^{er} au VII^e siècle. Paris.

de Vogüé, M. 1868–1877

Syrie centrale. Inscriptions sémitiques. Paris.

WADDINGTON, W.H. 1870

Inscriptions grecques et latines de la Syrie recueillies et expliquées. Paris.

Wetzstein, J.G. 1860

Reisebericht über Hauran und die Trachonen nebst einem Anhange über die sabäischen Denkmäler in Ostsyrien. Berlin.

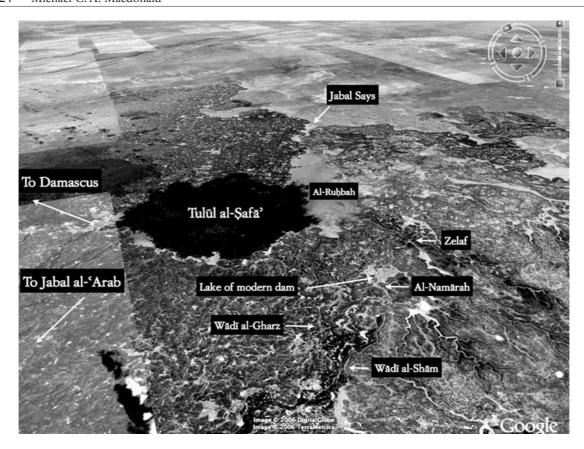


Fig. 1 A satellite photograph showing al-Namāra in its geographical context.

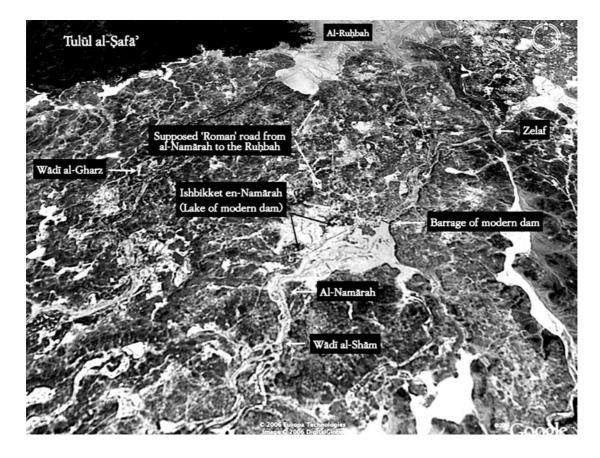


Fig. 3 A satellite photograph showing the area surrounding al-Nam \bar{a} ra.



Fig. 2 The 'island' of al-Namāra in the basin formed by Wādī al-Shām and its tributary, looking west.






Fig. 4 The mediaeval mausoleum on the summit of the island at al-Namāra. – a: the east side showing the re-use of the stone doors and inscribed lintel from the Roman fort. – b: the south side with an arched entrance. – c: Detail of the arched entrance.



Fig. 5 A Bedouin campsite at al-Namāra.




Fig. 6 U-shaped campsites at al-Namāra.





Fig. 7 Fields at al-Nam \bar{a} ra. – a: a field with a dividing wall. – b: a field with piles of stones within it.



Fig. 8 An irrigation channel more than 2.5 km long.



Fig. 9 A water-catchment basin south-east of the island.



Fig. 10 A Roman well in the bed of the small wadi east of the island, accessible via an enclosed ramp.



Fig. 11 The enclosed access route from the top of the island to the well shown on Fig. 10.

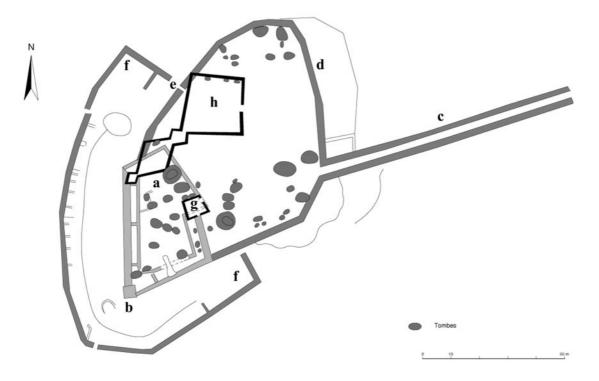


Fig. 12 A plan of the structures on the summit of the island. – a: Within the grey lines, the plan of the Roman fort. – b: The square tower at the southern end of the fort. – c: The enclosed ramp to the well(s). – d: The wall of uncertain age around the perimeter of the summit. – e: The small north-western opening in the perimeter wall. – f: An enclosure wall of uncertain age or purpose half way down the western and southern slopes of the island. – g: The mediaeval mausoleum. – h: A large enclosure of uncertain date.




Fig. 13 Roman inscriptions and graffiti on and around the island. – a: The Greek inscription reused as the lintel to the mausoleum. Cagnat/Lafaye 1906, no. 1255. – b: A Latin graffito of the *Leg[io] III Cyr[enaica]* (Waddington 1870, no. 2281). – c: A Greek graffito by a *dromedarius* (Litmann *et al.* 1915, no. 747).



Fig. 14 Rows of headstones in a necropolis on the plateau north of the island.



Fig. 15 The tomb of Mar' al-Qays, near al-Namāra, looking east.



Fig. 16 Details of the capitals from the tomb of Mar² al-Qays. – a–d: The four sides of Capital A, running consecutively left-to-right. – e: Capital B with no surviving decoration.